SUBJECT: Gate Permit	
Background:	Requested Separation Actions:
The county received an application from the City of Pendleton to place a gate on Old Airport Road on property owned by the City. The City is the only impacted property owner. The Public Works Director is recommending the Board approve the request.	Approve application for placement of gate on Old Airport Road and sign permit
ATTACHMENTS: Proposed Permit	
*********For Internal	Use Only*********
Checkoffs:	TO 1 COM C
<ul><li>( ) Dept. Heard (copy)</li><li>( ) Human Resources (copy)</li></ul>	To be notified of Meeting: Tom Fellows
( X ) Legal (copy) ( Other - List:)	Needed at Meeting:
**************	*******
Scheduled for meeting on: October 20, 2021	
Action taken:	
*************	******
Follow-up:	

AGENDA ITEM FOR ADMINISTRATIVE MEETING

FROM (DEPT/ DIVISION): County Counsel

( ) Discussion only ( X ) Action

## COUNTY ROAD GATE PERMIT

## **AGREEMENT**

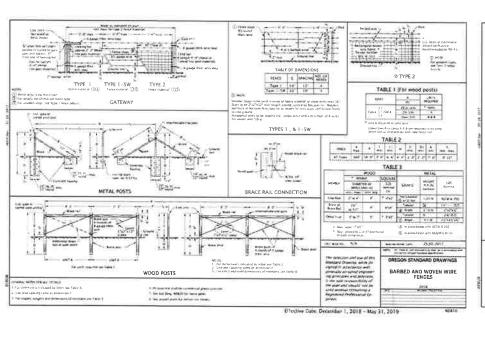
THIS AGREEMENT, made and entered into the day last signed as indicated on Page 2, by and between
CITY OF PENDLETON after referred to as Owners, and UMATILLA COUNTY, a
political subdivision of the State of Oregon, hereinafter referred to as County.
WITNESSETH:
WHEREAS, Owners are the record owners or leaseholders of real estate in Umatilla County, and
WHEREAS, Owners desire to have installed a gate on County Road, which is located
on their property, and
WHEREAS, County desires to assist Owners in preventing unwanted trespass and illegal dumping, and
WHEREAS, ORS 368.056 allows the County governing body to issue permits for gate installations on
Public Roads under the jurisdiction of the County:

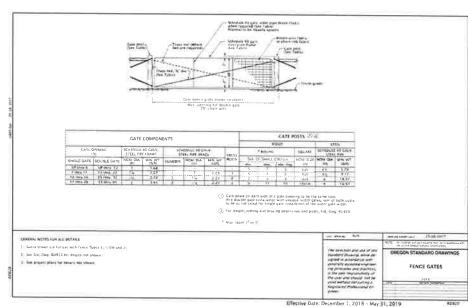
NOW THEREFORE, in consideration of the mutual covenants and promises contained herein, the parties hereto mutually agree as follows:

- 1. Owners agree to construct or have constructed, at no expense to the County, a gate or gates across the county road or roads at the location specified above, and to maintain said gate at no expense to the County in a condition satisfactory to the Umatilla County Director of Public Works.
- 2. Owners further agree to insure and assume responsibility for any liability or potential liability associated with the use of said gate by themselves, the public, or any other entity. Owners shall save and hold harmless the County from any claim or action arising out of any injury to person or to property that may occur as a result of the use of or operation of this gate. Notwithstanding the foregoing obligations of Owners with respect to the use of or operation of said gate, County acknowledges and agrees that the County remains responsible and liable for the maintenance, operation and use of the road by the public to the same extent as any County Road.
- 3. Owners further agree that should Owners fail for any reason to fulfill any duty or responsibility contained within this agreement to the total satisfaction of the Umatilla County Board of Commissioners, that County has the absolute right to remove said gate and to assess against and collect from Owners the cost of said removal.

IN WITNESS WHEREOF, the parties have signed this agreement this 6 day of 00000, 2021. **OWNERS** BOB PATTERSON, PUBLIC WORKS DIRECTOR OWNER'S PROJECT REPRESENTATIVE CZTY OF PENDLETON UMATILLA COUNTY PUBLIC WORKS DEPARTMENT Tom Fellows Public Works Director **UMATILLA COUNTY** Commissioner George Murdock Commissioner John Shafer Commissioner Dan Dorran ATTEST: Office of County Records

Records Officer





NOTICE

O 1/2 1

IF THIS MAD DESS
NOT INSIGNED I

THEN PARAMING IS
NOT TO SCALE

REVISION

DESIGNED
TMS
DRAWN
ILA
CHECKED





NEW AIRPORT RESERVOIR & BOOSTER STATION PROJECT

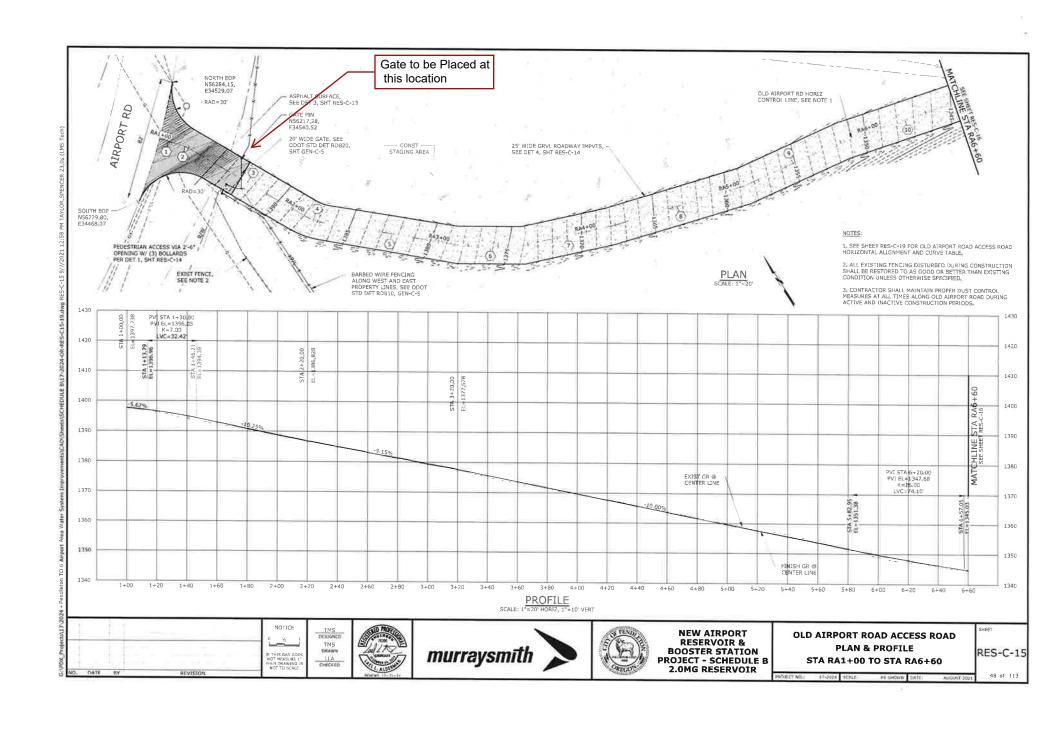
ODOT STANDARD DETAILS

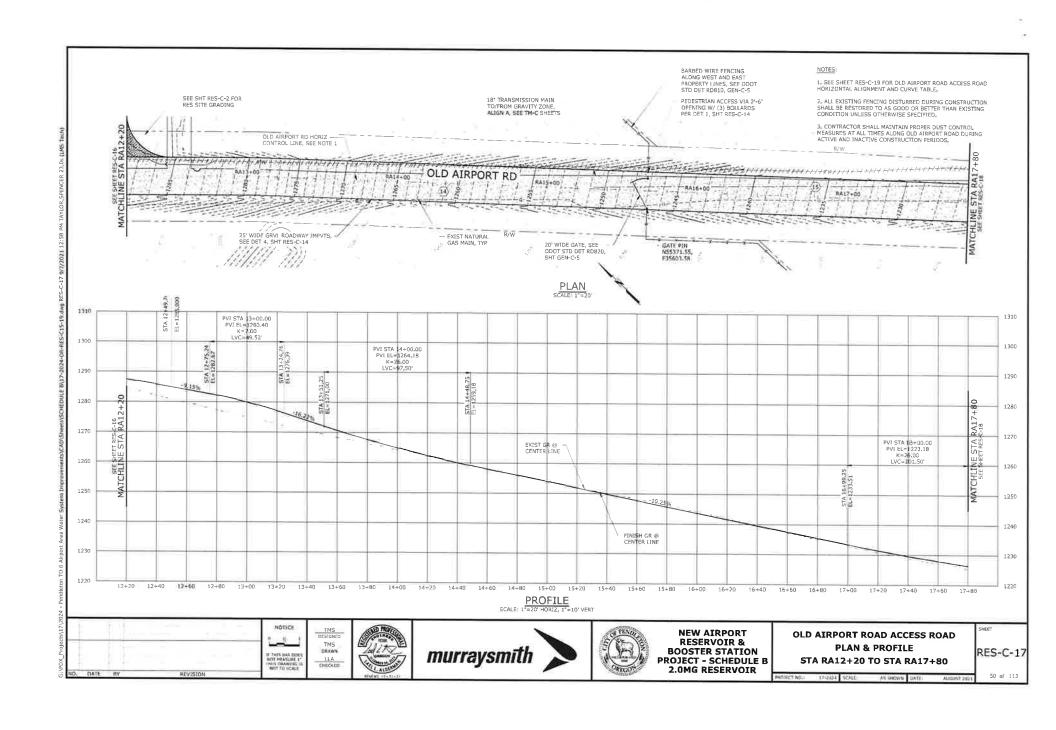
GEN-C-5

PROJECTINO.: 17-2024 SCALE: AS SHOWN DATE: AUGUST 2021

10 of 113

smith >





NOTE: SEE SHEETS RES-C-15, RES-C-16, RES-C-17, AND RES-C-18 FOR ALIGNMENT 'RA' OLD AIRPORT ROAD ACCESS ROAD.

НС	OLD AIRP	ORT ROAD ALIGNMENT			BLE
LINE/ CURVE NO.	START POINT	END POINT	LENGTH	RADIUS	BEARING/ DELTA
1	STA RA1+00 N56257,20 E34501,68	STA RA1+12 N56248,42 E34509,63	11,85	N/A	: S42°09'43"F
(2)	STA RA1+12 N56248,42 E34509,63	STA RA1+23 N56239.38 E34515.89	11,03'	42.50	14°51'49"
3	STA RA1+23 N56239.38 E34515.89	STA RA2+08 N56163,91 E34554,84	84,931	N/A	S27°17'54"E
4	STA RA2+08 N56163.91 E34554.84	STA RA2+23 N56151,72 E34564,28	15,51	42,50'	20°54'31"
5	STA RA2+23 N56151,72 E34564 28	STA RA3+13 N56091,71 E34631,41	90_04	N/A	548°12'24*E
<b>(6</b> )	STA RA3+13 N56091,71 E34631.41	STA RA3+57 N56068,36 E34667,84	43.27	N/A	S57°19'50*E

НС	OLD AIRP RIZONTAL A	ORT ROAD / ALIGNMENT			BLE
LINE/ CURVE NO.	START POINT	END POINT	LENGTH	RADIUS	BEARING/ DELTA
7	STA RA3+57 N56068.36 E34667.84	STA RA4+17 N56047_75 E34724_19	60,00'	N/A	S69°54'45°E
⟨₿⟩	STA RA4+17 N56047,75 E34724,19	STA RA5+09 N56023 02 E34813 53	92,70'	N/A	S74°31'40"E
9	STA RA5+09 N56023.02 E34813,53	STA RA5+81 N56013.40 E34885.01	72,12	N/A	S82°20'11"E
10	STA RA5+81 N56013.40 E34885.01	5TA RA6+69 N55992,79 E34970,23	87.68'	N/A	\$76°24'18"
11)	STA RA6+69 N55992,79 E34970,23	STA RA7+94 N55943,73 E35084,77	124,61	N/A	566°48'49"F
12	STA RA7+94 N55943,73 E35084,77	STA RA8+11 N55933,86 E35098.92	17,37	42,50'	23°24'40"

Н		ORT ROAD A ALIGNMENT			BLE
LINE/ CURVE NO.	START POINT	FND POINT	LENGTH	RADIUS	BEARING/ DELTA
(13)	STA RAB+11 N55933,86 F35098,92	STA RA13+09 N55572_10 E35441_05	497,92'	N/A	S43°24'10"E
(14)	STA RA13+09 N55572,10 E35441,05	STA RA15+61 N55383_65 E35608_55	252_13'	N/A	541°37'50"E
(15)	STA RA15+61 N55383,65 F35608,55	STA RA17+94 N55209 54 F35763 30	232,94'	N/A	541°37'51"E
(16)	STA RA17+94 N55209_54 E35763_30	STA RA19+98 N55045.96 E35884,96	203,86	N/A	S36°38'23"E
(17)	STA RA19+98 N55045_96 E35884_96	STA RA20+39 N55013.13 E35909.37	40,91	N/A	\$36°38'23"E
(18)	STA RA20+39 N55013 13 E35909 37	STA RA22+00 N54879,76 E35999,81	161,14	N/A	\$34°08'23"E

DODGET FROM

AMAN TO BE FILLED WITH EXC

MUST REACH.

DUD AIRPORT RD

OUD AIRP

NOTICE

O 15

FITHS BAS DO SHAHE BAS WILL BAS WI

TMS
DESIGNED
TMS
DRAWN
LLA
CHECKED







NEW AIRPORT RESERVOIR & BOOSTER STATION PROJECT - SCHEDULE B 2.0MG RESERVOIR

NORTHERN OLD AIRPORT ROAD GRADING PLAN

CT NO. 11-3024 SCALE: AS SHOWN DATE: AUGUST 3001

RES-C-19